APPLYING GPS TECHNOLOGY TO MITIGATE V/PD RUNWAY INCURSIONS



Embry-Riddle Aeronautical University 600 S. Clyde Morris Blvd. Daytona Beach, FL 32114

Joost Vlek, Project Lead

Richard Genge

Andrew Wilhelm

Faculty Advisor:

Dr. Seth Young

April 16, 2008

Executive Summary

This report addresses the Runway Safety / Runway Incursions Challenge of the FAA Design Competition for Universities, 2007 – 2008 academic year. The research and proposed technology presented in this report focuses on a growing segment of runway incursions, vehicle deviations. Vehicle deviations are the primary segment of overall vehicle/pedestrian incursions (V/PD's) which account for nearly 17% of the total runway incursions between 2003 and 2006.

A solution designed to minimize the likelihood of a vehicle incursion by achieve improving airside ground vehicle drivers' situational awareness, particularly during times of reduced visibility, is proposed. The solution proposed is an enhancement of currently market-available GPS moving map devices, installed in vehicles operating around the airfield, adapted to the airfield environment and equipped with visual and aural warnings when approaching a runway environment. The solution was developed by way of a thorough literature review, empirical research, initial development and testing, interactions with airport operators, the FAA, technology experts, and members of academia in the fields of flight training, business, and human factors. Operational models, development and maintenance strategies, and cost-benefit analyses were performed to justify the applicability of this proposed technology.

Outcomes of research, development, and testing revealed highly successful results. In addition, cost estimates of implementation on a wider scale are found to be significantly less than alternative technologies. It is hoped that the technology proposed in this research be considered for further development.

Table of Contents

1.	Intro	oduction / Problem Statement	1
2.	Bacl	kground and Literature Review	2
	2.1	Runway Incursions Defined	2
	2.2	Causes of Runway Incursions	6
	2.3	Focus of Study: V/PD Incursions	7
	2.4	Current Measures to Prevent Runway Incursions	10
	2.5	Future Technologies	18
	2.6	Limitations of Current Technologies	19
3.	Tear	m's Problem Solving Approach to the Design Challenge.	26102020203035384-1A-1A-2A-5A-6A-12A-15
	3.1	Approach and proposed solution to the Design Challenge	20
	3.2	Description of Technology	21
	3.3	Interaction with industry and academia	28
4.	Safe	ety / Risk Assessment.	30
5.	Proj	ected Impacts of Design and Financial Analysis	35
6.	Sum	nmary and Conclusions	38
Aj	ppendix	x A: Contact Information	. A-1
Aj	pendix	x B: Description of University	A-2
Aj	pendix	x C: Description of non-university partners	A-4
Aj	pendix	x D: Design Proposal Submission Form	A-5
Aj	pendix	x E: Evaluation of Educational Experience	A-6
Aj	pendix	x F: References	A-12
Aj	pendix	x G-1: Interview Reports and Meeting Reports	A-15
Αı	opendix	x G-2: Cost Calculations	A-26

Table of Figures

Figure 2-1: Runway Incursions by Airport, 2003 – 2006	4
Figure 2-2: Runway Incursion Severity Categories	4
Figure 2-3: FY 2007 and FY 2008 (Oct-Jan) reported Runway Incursion Data	5
Figure 3-1: Proposed GPS based satellite navigation system.	21
Figure 3-2: Position referencing using multiple GPS satellites.	23
Figure 3-3: Prototype GPS Technology in operations vehicle	29
Figure 4-1: Predictive Risk Matrix	31
Figure 4-2: Procedure of Updating Digital Maps	34
Figure 5-1: Per Unit Implementation Cost Estimates	37
Figure 5-2: Costs of GPS Devices per unit Related to Number of Devices Ordered	37
Figure 6-1: Potential Schedule for Pilot Project	39

Case 509987, JFK, 9/4/2006, 0630, a PANYNJ-vehicle entered onto Runway 13R without ATC clearance as an aircraft was just completing its landing roll. closest proximity was estimated at 6000 feet. ATCT gave clearance for Rwy 13L, the driver believed it was for Rwy 13R & then proceeded to drive on Rwy 13R. This case is blamed on situational awareness. "failed to maintain situational awareness"

Case 506653, DFW, 4/14/2007, airport electrician, maintenance 351, was enroute to runway 17C-35c for electrical work. He passed the hold line on the west side of runway 17R-35L but did not pass the runway edge. He lost situational awareness and has been suspended from airfield driving duties pending completion of driver re-training.

1. Introduction / Problem Statement

This report describes research performed in response to the Federal Aviation Administration's "Airport Design Competition for Universities" call for proposals for the 2007 – 2008 academic year. The research conducted for this proposal was performed by a group of graduate and undergraduate students at Embry-Riddle Aeronautical University's Daytona Beach campus, under the project management of Joost Vlek, graduate student in the university's MBA program. The faculty advisor for this project was Dr. Seth Young, Associate Professor in the university's College of Business.

The focus of this research falls under the "Runway Safety / Runway Incursions Challenges" competition category. Specifically, this proposal describes the potential for mitigating runway incursions caused by ground vehicles operating on an airfield by adapting currently available GPS moving map navigational technologies to the airfield environment. As this proposal describes, the results of this research provide a solid foundation supporting the group's hypothesis that implementation of such technologies would be beneficial from both an operational effectiveness and cost efficiency perspective.

This proposal begins by describing runway incursions and identifying current technologies developed to address runway incursions by way of a comprehensive literature review. The proposal then describes the group's proposed technology from a technical perspective, and provides results of empirical knowledge gained from a variety of sources to support the proposed technology.

April, 2008

2. Background and Literature Review

2.1 Runway Incursions Defined

On October 1, 2007 the FAA adopted the International Civil Aviation Organization's (ICAO) definition for runway incursions as "any occurrence at an aerodrome involving the incorrect presence of an aircraft, vehicle or person on the protected area of a surface designated for the landing and take-off of aircraft". Prior to this definition change, the FAA defined incidents which occur without an aircraft in potential conflict as a "surface incident" and not a runway incursion, for example, an aircraft crossing an otherwise empty runway without authorization.

[1] This definition change has resulted in a dramatic increase of reported runway incursions, and an increased emphasis on finding ways to mitigate their occurrences. The technology discussed in this proposal seeks to address this issue in a focused, feasible, and cost effective manner.

The FAA recognizes three types of runway incursions; Pilot Deviations, Operational Errors / Deviations, and Vehicle / Pedestrian Deviations.

Pilot Deviations (PD): Pilot deviations are incursions that result from pilots who violate a Federal Aviation Regulation (FAR). For example, a pilot fails to obey air traffic control instructions to not cross an active runway when following the authorized route to an airport gate.

[2] This is the most common type of runway incursion.

April, 2008

Operational Errors / Deviations (OE/D): Operational errors / deviations are runway incursions as a result of errors by an air traffic controller. This could vary from breaching minimum separation requirements, to assigning aircraft operations to closed runway areas, or allowing

aircraft to operate on a runway that has been cleared prior for ground operations or vice versa.

Vehicle / Pedestrian Deviations (V/PD): Vehicle / Pedestrian Deviations are runway incursions that result from objects (pedestrians, vehicles, etc.) interfering with aircraft operations by entering or moving on the movement area without authorization from air traffic control, including ground personnel taxiing or towing aircraft for reasons like maintenance or gate repositioning. [2]

Between FY2003 and FY2006 (FAA fiscal years beginning Oct 1 of the previous calendar year), Pilot Deviations were responsible for 54% of all runway incursions. Operational Errors / Deviations for 29%, and Vehicle / Pedestrian Deviations accounted for 17% in the same period.

[2] Figure 2-1 illustrates the distribution of these runway incursions by category, for the 35 public use airports in the FAA's Operational Efficiency Program (OEP).

April, 2008

OEP-35 Distribution of Runway Incursion Types for FY 2003 through FY 2006

OEP-35 Distribution of Runway Incursion Types for FY 2003 through FY 2006

OE/PB OE/PB

Figure 2-1: Runway Incursions by Airport, 2003 – 2006 [2]

There are four severity categories of runway incursions, as illustrated in Figure 2-2, ranging from category D, "little or no chance of collision" to category A, "a collision occurred or extreme action required to avoid a collision was required".

Increasing Severity Category D Category C Category B Category A Little or no chance of Separation decreases but Separation decreases Separation decreases and collision but meets the there is ample time and and there is a significant participants take extreme definition of a runway distance to avoid a potential for collision action to narrowly avoid a potential collision incursion collision, or the event results in a collision

Figure 2-2: Runway Incursion Severity Categories [2]

FAA Airport Design Competition for Universities Runway Incursion Mitigation Technology Proposal Embry-Riddle Aeronautical University, Daytona Beach J. Vlek, Project Lead, S. Young, Faculty Advisor April, 2008 page: 4

According to the FAA 2007 Runway Safety Report, category A and B incursions combined accounted for 5%, category C accounted for 30%, and category D for 60% of the runway incursions during the period FY2003 up to and including FY2006.

Data on runway incursions for FY2007 and the first four months of FY2008 vs. FY2007 reveals a significant increase in runway incursion totals and a change in percentage distribution especially in Pilot Deviations (PDs), and Vehicle Pedestrian Deviations (V/PDs), as illustrated in Figure 2-3.

Figure 2-3: FY 2007 and FY 2008 (Oct-Jan) reported Runway Incursion Data

FY 2008 (Oct – Jan) FY 2007

Year	OE/D	PD	VPD	TOTAL
2008	36	193	71	300

Year	OE/D	PD	VPD	TOTAL
2007	105	209	56	370

[3]

April, 2008

page: 5

This increase in incursions, particularly for FY 2008, is hypothesized to be a result of the redefinition of runway incursions to ICAO standards, particularly for V/PD's. Further research also revealed that there was an increase in class C and D runway incursions, in particular. In just four months, FY 2008 is already close to the number of runway incursions of each individual fiscal year from 2003 onward. [3]

2.2 Causes of Runway Incursions

Runway incursions happen due to a variety of reasons and often result as a series of failures or circumstances. For example, an operational error could be avoided by a pilot clearly viewing and anticipating the situation ahead of him. Analysis of data reveal that the number of runway incursions is less at airports with lower traffic volumes, a simple airside layout, and during times of clear weather than at airports that have high traffic volumes, a complex airside layout, or during low visibility conditions. Specific causes of runway incursions include:

Reduced situational awareness due to confusing airport layouts: An unclear airport geometry or layout of taxiways and runways could get pilots and vehicle operators confused. Also, after airport expansion projects, the taxiway layout might be looking less logical than before.

Reduced Situational Awareness due to visibility limitations: Night time and adverse weather conditions, like fog, snow, or heavy rainfall decrease visibility. In addition to reduced situational awareness, low visibility situations offer less time to respond to a dangerous situation.

Reduced situational awareness not only increases the risk of an aircraft or vehicle entering a runway when unauthorized, but also reporting the vehicles location on the airfield incorrectly. Under reduced visibility conditions, air traffic control facilities may not be able to confirm the location of the vehicle, which may lead to ATC giving clearances that may result in runway incursions.

High Traffic Volume: A high intensity of traffic leads to a higher workload for air traffic

controllers. This could result in a higher experience of stress, which in turn could may lead to

incursions as a result of operational error.

Communication errors. Examples are the use of non-standard phraseology, or differences in

standard phraseology, and squelched messages. All of these three factors were involved in the

Tenerife incursion, still the biggest aviation disaster in the world today with 583 fatalities. There

are differences in phraseology between ICAO and FAA standards. One of these differences is the

phraseology used for holding at a runway. This problem especially happens at airports with

international traffic.

2.3 Focus of Study: V/PD Incursions

The technology discussed within this proposal focuses on reducing Vehicle / Pedestrian

Deviations. Therefore, a focused analysis of V/PD incursions is provided.

According to the FAA, a vehicle or pedestrian deviation (V/PD) includes pedestrians, vehicles,

or other objects interfering with aircraft operations by entering or moving on the movement area

without authorization from air traffic control. It is important to note that this runway incursion

type includes mechanics taxiing aircraft for maintenance or gate re-positioning. Sometimes the

pedestrian or vehicle conflicts with an aircraft landing or taking off which could result in a

runway incursion. Even if the vehicle or pedestrian does not enter a runway, the deviation can

April, 2008

page: 7

divert the controller's attention from aircraft and other vehicles, which could result in an incident or accident. [2]

Based on empirical FAA runway incursion data for the Chicago O'Hare, Atlanta Hartsfield-

Jackson, and Philadelphia International Airports, the three airports in the United States with the most V/PD's, approximately 90% of all V/PDs are vehicle deviations, while under 10% are caused by pedestrians. At these airports, V/PDs in total, in fact, accounted for between 60 and 75% of all runway incursions on these complex and busy airfields. Many of these deviations were found to be a result of "lost situational awareness". Empirical research conducted at the

instances, loss of situational awareness, even at less complex or busy airfields, may occur, either

Daytona Beach International Airport, which has only one reported V/PD, also found that in many

due to reduced visibility, driver distraction, or merely from routine lack of focused concentration.

The FAA's "Runway Safety Blueprint 2002-2004", issued in July 2002, "define(s) and prioritize(s) many of the coordinated efforts between the FAA and the aviation community to reduce runway incursions". The document states that "Improved awareness efforts and compliance are required to reduce runway incursions. A frequent reason runway incursions occur is loss of situational awareness." [4]

In August 2007, the FAA issued a Call to Action to all airport operators and vehicle operators to accept more responsibility for vehicle and pedestrian movements. As a result of the recent Call

FAA Airport Design Competition for Universities Runway Incursion Mitigation Technology Proposal Embry-Riddle Aeronautical University, Daytona Beach J. Vlek, Project Lead, S. Young, Faculty Advisor

April, 2008 page: 8

to Action, the FAA has made the following four recommendations in order to help mitigate V/PD related runway incursions:

1. All airports with more than 1.5 million annual enplanements to voluntarily accelerate the enhancement of new markings (Enhanced Taxiway Centerline Markings) that were originally required by the FAA by June 30, 2008.

All airports certificated under Part 139 (with fewer than 1.5 million annual enplanements)
develop plans to voluntarily upgrade existing markings (install Enhanced Taxiway

Centerline Markings), even though it is not required.

3. All other certificated airports to voluntarily develop plans to require annual recurrent training to all individuals with access to the movement area.

4. Air carriers to establish mandatory recurrent training for non-pilot employees who operate aircraft or vehicles on the airfield.

In the event of a V/PD the following actions are to take place: [5]

1. The ATCT completes FAA Form 8020-24, Preliminary V/PD Deviation Report.

2. FAA Airports Division issues a Letter of Investigation to the airport operator.

3. The airport operator investigates the incident, initiates corrective actions as appropriate, and sends a report to the FAA Airports Division.

4. The FAA Airports Division also investigates the incident, reviews the airport's ground vehicle program and incident report on the V/PD.

5. The Airport Certification Inspector determines appropriate action and issues a closeout

letter, Warning Letter, Letter of Correction, or initiates civil penalty action as a result of

the FAA's investigation.

6. The Airport Certification Inspector completes FAA Form 8020-25, *Investigation of V/PD*

Report.

2.4 **Current Measures to Prevent Runway Incursions**

Numerous measures have been introduced to mitigate or prevent runway incursions. Among

them are new technologies, including facility-based controller notification equipment, ground-

based flight crew notification equipment, on-board flight crew notification systems, and

infrastructural measures.

Various technologies that are considered "Facility-Based Controller Notification Equipment"

include:

Airport Surface Detection Equipment-Model 3 (ASDE-3): ASDE-3 "provides radar surveillance"

of aircraft and airport service vehicles at high activity airports to aid in the orderly movement of

aircraft and ground vehicles on the airport surface, especially during low or no visibility

conditions". [2]

Airport Movement Area Safety System (AMASS): AMASS prompts tower controllers with a

series of lights and sounds to respond to situations on the airfield that will potentially

compromise safety. AMASS is an add-on enhancement to the host ASDE-3 radar that provides

automated alerts and warnings to potential runway incursions and other hazards. AMASS

extends the capability of the ASDE-3 and enhances surface movement safety. It is currently

operational at 33 airports.

Airport Surface Detection Equipment, Model X (ASDE-X)" ASDE-X "provides high resolution,

short-range, clutter free surveillance information about aircraft and vehicles, both moving and

fixed, located on or near the surface of the airport movement area under all weather and visibility

conditions". [2] ASDE-X enables air traffic controllers to detect potential runway conflicts by

providing detailed coverage of movement on runways and taxiways. ASDE-X obtains

identification information from aircraft transponders.

ASDE-X is a more sophisticated surface detection technology than ASDE-3, with AMASS.

While AMASS is radar-based, meaning signals could be less accurate in rain and fog, ASDE-X

integrates data from a variety of sources, which includes radar and aircraft transponders, to give

controllers a more reliable view of airport operations. ASDE-X capabilities will be added to

many of the sites that already have AMASS, as well as to other busy airports.

Ground-Based Flight Crew Notification Equipment technologies include:

Final Approach Runway Occupancy Signal (FAROS): FAROS alerts pilots for potential runway

April, 2008

page: 11

incursions. FAROS, currently being tested by the FAA at Long Beach Airport, is a "fully

FAA Airport Design Competition for Universities Runway Incursion Mitigation Technology Proposal Embry-Riddle Aeronautical University, Daytona Beach J. Vlek, Project Lead, S. Young, Faculty Advisor automated system using inductive loop sensors embedded in the runway and taxiway surfaces to

detect aircraft and vehicles entering and exiting the monitored zones". [2] When the runway is

occupied by a potentially hazardous target, the system flashes the Precision Approach Path

Indicator (PAPI) lights as a visual indicator to pilots on approach without controller input.

Runway Status Lights (RWSL): RWSL alert pilots for potential runway incursions. RWSL is a

supplement to existing pilot procedures, training and visual monitoring. The lights operate

automatically and are controlled via processing of surface surveillance information without the

need for controller input. RWSL has two components, namely Runway Entrance Lights (RELs)

and Takeoff-Hold Lights (THLs).

Surface and terminal surveillance systems, such as ASDE-X and AMASS, detect the presence

and motion of aircraft and vehicles on or near the runways; the Runway Status Light safety logic

then assesses any possible conflicts with other surface traffic. Red in-pavement runway entrance

lights are illuminated if the runway is unsafe for entry or crossing, and red in-pavement takeoff

hold lights are illuminated if the runway is unsafe for departure. THLs have been installed and

have been under evaluation at DFW since January, 2006. [2]

Runway Incursion Prevention System (RIPS): RIPS integrates several advanced technologies

into a surface communication, navigation and surveillance system for flight crews and air traffic

controllers. RIPS came out through NASA's Langley Research Center and the FAA. "RIPS

combines a head-down cockpit display of an electronic moving map of airport runways and

April, 2008

page: 12

FAA Airport Design Competition for Universities Runway Incursion Mitigation Technology Proposal taxiways with a head-up display that gives pilots real-time guidance." [6]. The system shows and

sounds an alert if another plane or vehicle is about to encroach onto the runway. "RIPS also uses

specially developed computer software, GPS signals and ground technologies developed by the

FAA's Runway Incursion Reduction Program" (Runway Incursion). Components of the systems

include technologies that will provide flight crews with vital airborne and ground information,

including terrain, ground obstacles, air traffic, landing and approach patterns and detailed airport

surface maps.

"Research during both simulation and flight tests for commercial and business aircraft operations

has demonstrated that these technologies can significantly increase situational awareness and

reduce the occurrence of runway incursions." [7] However, the experiment, at Dallas / Fort

Worth (DFW), showed large individual differences between pilots and their awareness. On the

other hand, researchers did come to the conclusion that aural and graphical alerting systems

prevented pilots from maneuvering into runway incursion situation, since the incursion aircraft

received an alert before taxiing onto the active runway. [6, 7]

Autonomous Runway Incursion Prevention System (ARIPS): On September 7, 2006, Norris

Electro Optical Systems Corporation conducted a successful demonstration of the Autonomous

Runway Incursion Prevention System (ARIPS), at the T. F. Green Airport, Providence, Rhode

Island. ARIPS was specifically designed to detect and prevent airport runway collisions or

incursions by providing instantaneous and direct warnings to flight crews. ARIPS employs

FAA Airport Design Competition for Universities

Runway Incursion Mitigation Technology Proposal

April, 2008
page: 13

ultraviolet light that is not affected by fog, rain or other weather conditions detrimental to safe airport operations.

Automatic Dependent Surveillance-Broadcast (ADS-B): ADS-B is a system that is based on a satellite Global Position System (GPS). It is intended to keep safer and shorter distances between aircraft in flight and on runways. The system uses transponders in aircraft to determine exact aircraft position, heading, air speed, its flight number and whether the aircraft is turning, climbing, or descending. The signal contains information that is updated, via satellite, every second, which provides much more accuracy for pilots in the air and on the ground as well as for controllers and airport operating personnel. ADS-B uses ground stations that have a sending radius of 150 to 200 miles. "ADS-B ground stations add radar-based targets for non-ADS-Bequipped aircraft to the mix and send all of the information back up to the equipped aircraft – this function is called Traffic Information Service-Broadcast (TIS-B)". [8] It also gathers National Weather Service and flight information, and sending them back up in a graphical format – this function is called Flight Information Service-Broadcast (FIS-B). ADS-B is not only a system for the sky, it will also reduce the risk of runway incursions through a mapping system that will provide precise location of aircraft on the airfield, that will give pilots and air traffic controllers better chances to organize airfield traffic even in bad weather conditions. [8]

United Parcel Service (UPS) and other U.S. cargo carriers conducted ADS-B operational test first in 1999, installing the system in four of their aircraft each, to collect and evaluate the data.

Operational service showed some weak links in the system but Human Factor experts from

April, 2008

NASA evaluated the system during the trails and suggested several changes to the system to

make it more effective. As of today, UPS has already committed to installing the system in its

entire fleet. [9] On May 31, 2007, the FAA Capstone Program came to a major success when

ADS-B technology got approved for air traffic separation in Alaska airspace, and it will soon be

further developed for its deployment on a national basis. [10]

The FAA and the aviation industry are working very hard to make ADS-B succeed. RTCA (a

scientific advisory group that assists the FAA on technical issues) and ICAO are responsible for

the systems standards and procedures. Manufacturers of avionics for equipment needed to

support the new technology are Garmin AT and Chelton Flight Systems. Ground Infrastructure

technology will be developed by companies like Sensis Corporation, Thales, ERA, and CNS

Systems. [11] The Program by the FAA for the implementation of ADS-B on the east coast of

the United States is called "Safe Flight 21". The program is based on the same systems and

principles as the approved Capstone Program in Alaska. [12]

Embry-Riddle Aeronautical University currently implements ADS-B in its fleet of training

aircraft. As part of this study, empirical analysis was performed to fully understand the benefits

of this technology.

Runway Awareness and Advisory System (RAAS): Developed by Honeywell, RAAS is "designed

April, 2008

page: 15

to provide additional information on the aircraft position relative to runways during surface

operations and on final approach ... by delivering aural advisories". The advisories catalog

FAA Airport Design Competition for Universities
Runway Incursion Mitigation Technology Proposal

includes "10 advisories that are generated on the basis of aircraft inputs to an Enhanced Ground

Proximity Warning System (EGPWS), such as GPS position, heading and ground speed, in

conjunction with a runway database." [13] The advisories of the system include 5 routine

advisories when an aircraft is approaching a runway in the air, on the ground, or on the runway

itself. RAAS is using the database inputs to generate the applicable advisory. Another five

advisories of RAAS are non-routine advisories that try to draw the pilot's attention in dangerous

situations in the air and on the ground. For RAAS usage, an aircraft need to posses an EGPWS in

the version Mk V or Mk VII which has a source of GPS data and terrain database. [13]

Surface Area Movement Manager (SAMM): A system similar to RAAS is SAMM, developed by

the Aviation Communication Surveillance Systems (ACSS) and United Parcel Service (UPS).

SAMM is part of the ADS-B's SafeRoute application suite, "it provides an airport surface map

and tracks the movement of the crew's own aircraft plus other ground and airborne traffic in the

terminal area." [13]

Infrastructure Measures include:

Runway Lead-On Lights: Enhanced taxiway lighting, has been implemented at intersections of

taxiways to runways. While normal taxiway centerline lights are green, when approaching a

runway the lights are alternated green and yellow, to enhance awareness of a runway intersection

April, 2008

page: 16

in the immediate vicinity.

FAA Airport Design Competition for Universities
Runway Incursion Mitigation Technology Proposal

Perimeter Taxiways: Perimeter taxiways eliminate the need for crossing runways. A downside is

that some perimeter taxiways result in excessive taxiing times, as is the case at Amsterdam

Airport Schiphol (AMS). Hartsfield-Jackson Atlanta International Airport was the first airport in

the country to build a perimeter taxiway in 2007. Construction has begun on perimeter taxiways

for the southeast section of Dallas-Fort Worth International Airport.

Modified runway geometries; The geometry along runway 7R-25L at Los Angeles International

Airport (LAX) is such that its high-speed exit taxiways directly lead to parallel runway 7L-25R.

Currently, LAX is addressing this by adjusting its airside geometry. There are plans to construct

a parallel taxiway in between parallel runways, so that rapid exit taxiways and exit taxiways do

not lead directly onto another active runway.

Retro-Reflective Marking: The use of retro-reflective marking at holding bars, standard at a lot

of airports, could provide more clarity to the users of the airport.

Enhanced Surface Markings: AC 150/5340-1J [14] incorporates guidance on the use of the

enhanced taxiway centerline markings and the surface holding position signs. Previously,

taxiway centerlines were marked with a solid yellow line. These modifications include dashed

yellow lines on either side of the solid line in or near the area of a runway.

Finally, training of airport ground vehicle drivers will teach the drivers where they can go

without ATC clearance, and that they know the procedures if they do need clearance. To aid in

FAA Airport Design Competition for Universities Runway Incursion Mitigation Technology Proposal Embry-Riddle Aeronautical University, Daytona Beach J. Vlek, Project Lead, S. Young, Faculty Advisor April, 2008

airfield driver training, the FAA has published an airport ground vehicle operations (AGVO)

guide that "provide(s) a general overview of safe procedures for driving on an airport". [15]

2.5 Future Technologies

Embry-Riddle Aeronautical University's "Integrated Airport" Research

Embry-Riddle Aeronautical University, in partnership with the Lockheed-Martin Corporation,

has begun to perform research on future technologies to improve efficiency and effectiveness at

airports across the globe, as part of its "Integrated Airport" research program. The objective is to

connect all aspects of the airport so that the correct information is being transmitted to the right

individuals at the right time, allowing them to make smart and knowledgeable decisions in

different situations. The benefits of this system would be astonishing with the most important

being the protection against runway incursions.

Some technologies are being considered include:

1. Airport Wide Information Management (AWIN): AWIN provides the ability to

exchange information and connection with the FAA SWIM network.

2. System Wide Information Management (SWIM): SWIM is a technology that the

FAA is in the process of developing to help with the sharing of FAA information

April, 2008

page: 18

such as temporary flight restrictions (TFRs), NOTAMS and the conditions of

navigational aids.

3. Automated Dependent Surveillance Broadcast (ADS-B)

4. Cameras that view aircraft departing and arriving

5. Virtual Camera System that displays all airport activity

6. Advanced Light Detection and Ranging (LIDAR). LIDAR identifies the hazards for

aircraft, such as wind hazards and wake vortices.

2.6 **Limitations of Current Technologies**

Nearly all of the current systems look at warning only pilots about potential dangers. Since the

majority of total runway incursions are due to pilot error or other reasons dealing with the pilots,

there is justification for targeting pilot deviations. However, there are few systems that account

for the approximately 17% of runway incursions that involve ground vehicles. Although

enhanced markings are useful in helping to prevent incursions, they are only useful when they

can be seen. During low visibility conditions the ground vehicles and taxiing aircraft may not see

the markings or may proceed to get on the incorrect taxiway. These errors are easily preventable

but still remain a potential reason for incursions to take place.

Most recently, The FAA and industry representatives announced a five-point, short-term

Runway Safety Plan to quickly implement and improve runway safety at airports in the United

States. [16] The reason for the Runway Safety Plan is the acknowledgement of "recent close

calls" at some of the busiest airports in the country that required immediate action. The Runway

Safety Plan concluded solutions in four main areas: cockpit procedure, airport signage and

markings, air traffic procedures, and technology. The FAA and the aviation community gave

April, 2008

page: 19

itself 60 days to go over and improve the topics stated above. However, mid- and long-term goal

areas include maximizing situational awareness, minimizing pilot distractions, and eliminating

runway incursions using procedures and technology. [16]

3. Team's Problem Solving Approach to the Design Challenge.

3.1 Approach and proposed solution to the Design Challenge

The design challenge addressed in this research was to develop a technology which would

contribute to the reduction of runway incursions caused by ground vehicles. The team identified

a set of criteria by which any developed technology would be evaluated. These criteria were:

• Effectively improves vehicle driver's situational awareness

• Actively provides alerts to drivers

• Effectively utilizes currently available "off-the-shelf" technologies

• Is flexible in its functionality

• Is cost effective to develop, implement, and maintain

Most of the current and future runway mitigation technologies focus on systems that warn pilots

and/or air traffic controllers of potential incursions. This sounds reasonable, because these are

the sources that are responsible for over 80% of all runway incursions. On the other hand, while

possibly helpful for pilots and controllers, it also gives these persons more tasks, or more data to

April, 2008

page: 20

process. Most existing systems also do not improve the situational awareness of, or provide any runway incursion warnings to, ground vehicle drivers.

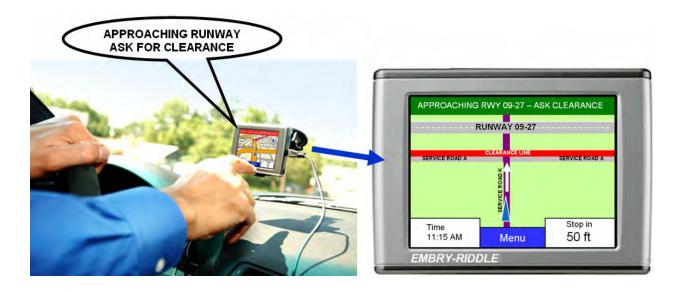
3.2 Description of Technology

It is clear from both literature and empirical research that at the busiest airports with the most complex airfields, V/PDs caused by lack of situational awareness are significant in numbers and potential severity, and have the greatest potential of benefiting from the technology described. As discussed in the 2002 FAA Runway Safety Blueprint, the FAA Runway Incursion Joint Safety Implementation Team determined that the moving map display systems were the most powerful intervention for runway incursion prevention. The FAA Blueprint states that "improving situational awareness of airport vehicle drivers with the voluntary implementation of moving maps in vehicles that operate on the airport.....would help prevent runway incursions caused by driver error and enhance their understanding of the operations on the airport." [4] Based on the above criteria, the team focused on adapting a portable satellite-based navigation equipment, that is, a GPS unit, with moving map technology, to the airfield environment. This proposed satellite navigation technology has recently widely been accepted for use in cars in cities and on highways, for the purpose of providing directions and information about various facilities and services, not for preventing incursions. However, the hypothesis is that such technologies can help reduce runway incursions on an airfield, as well.

April, 2008

Figure 3-1 illustrates the proposed technology.

Figure 3-1: Proposed GPS based satellite navigation system



The vehicles targeted for implementation of this proposed technology are those airside vehicles that regularly cross active airfield movement areas. Such vehicles include: ARFF vehicles, airport security vehicles, tugs that reposition aircraft for a gate change or haul to a maintenance hangar across the runway, buses that take passengers to and from remote aprons, snow removal vehicles, de-icing trucks, and whichever other vehicle crossing active areas, or whichever other vehicle that airports or airlines feel should be equipped.

The technology developed for this research is based on the GPS, or Global Positioning System.

The official name is NAVSTAR GPS. It is operated by the United States Department of Defense.

Comparable systems are the European Galileo Positioning System, under construction and interoperable with GPS, and the currently under restoration Russian GLONASS. China, India, and Japan are developing various comparable satellite systems as well.

April, 2008

page: 22

FAA Airport Design Competition for Universities Runway Incursion Mitigation Technology Proposal Embry-Riddle Aeronautical University, Daytona Beach J. Vlek, Project Lead, S. Young, Faculty Advisor As of January 2006 there are 29 GPS satellites in the nominal 24-satellite constellation. The satellites broadcast ranging codes and navigation data on two frequencies using a technique called code division multiple access (CDMA). [17] Both frequencies were chosen due to their low interference levels with each other, or with other transmitting satellites. GPS references multiple satellites to triangulate an exact position, as illustrated in Figure 3-2. Once a GPS receiver is switched on and a signal is acquired, the built-in software processes the codes sent by the satellites and outputs the specific location in terms of latitude, longitude, and height. To aid in automobile navigation, the software often references its position against a database of reference points, including roads and other points of interest. For vehicles operating on an airfield, a similar database of airfield infrastructure, waypoints, and critical intersections, would be created.

R3 R2 R1 D1 R1

Figure 3-2: Position referencing using multiple GPS satellites.

Until the year 2000, the United States Government reserved the right of switching the system to "Selective Availability", to intentionally degrade the accuracy of the system, for example in

times of war. The idea behind Selective Availability was that an enemy could not accurately use

GPS against the United States in warfare offensives. In 2000, the accuracy was limited to 100

meters in the horizontal and 156 meters in the vertical directions. [18] After 2000, a differential,

or relative positioning, method use employed. This method uses two receivers which

simultaneously track the same GPS signal. [17] Using today's technology, the accuracy has

increased from a few meters to only a few millimeters. This is accurate enough for applications

including driver navigation on public road networks, or to aid vehicles in navigating around an

active airfield.

The GPS device output is the vehicle's location shown on a display. The display shows an

Airport Moving Map that indicates holding bars, signs, and runways, taxiways and service roads

including their name. Furthermore, warning indicators would include a depiction of the runway

safety area through a red line indicated as "clearance line". This is called "geo-fencing". In

addition, audio warnings may be programmed. For example, when approaching a runway safety

area the device will give a voice prompt that says, for example, "Approaching Runway 09 - 27;

ask for clearance" along with providing a text prompt with the same message.

The device should be placed in the middle of the vehicle's dashboard, close to the window,

rotated to face the driver, in order not to lose sight of the surroundings ahead, and to minimize

distraction.

FAA Airport Design Competition for Universities Runway Incursion Mitigation Technology Proposal Embry-Riddle Aeronautical University, Daytona Beach April, 2008

The GPS receiver equipped in ground vehicles is proposed to have the following minimum requirements:

- Power button.
- GPS chip that processes location and software rendering 3D maps and own position.
- Airport Moving Map to be loaded onto device.
- Mini-USB connector or memory slot card that enables map-uploads.
 Alternative, more expensive technology wise, is to upload the devices wireless, for example by GSM. This will require antennae on the devices and extra software.
- Voice Prompts software. Voice prompt could be provided in any language.
- Volume knob.
- Display size 2.8" wide by 2.1" high or bigger; brightness adjustable.
- Zoom function. Touch screen enables zooming in and out on map.
- Display resolution, WxH: 320 x 240 pixels or bigger.
- Display type: QVGA color antiglare TFT with white backlight.
- Device to be powered by vehicle battery to prevent usage of disposable or rechargeable batteries that last 4 to 8 hours only.
- Device to be mounted to vehicle to prevent theft, or any other appropriate theft preventative measure.
- Device to be protected against weather elements where applicable and where subject to outside influences; extreme heat, cold, rain, snow, hail.

• Points of interests can be saved on the digital map. For example, pavement grids, spotted fox holes, F.O.D, cracks in pavement breach in a fence, and the like. [18]

For each airport where the technology is to be implemented, a database containing all important elements of the airfield must be created. These elements include specific locations of all runways, taxiways, service roads, ramps, intersections, obstructions, signs, and markings. Using this database, a "moving map" of the airfield may be displayed on the GPS receiver unit.

The map is digital and has to be prepared with Geographic Information System (GIS) technology. The devices are to be equipped with a GPS chip and loaded with software that manipulates and displays the map in 3D, and that displays real-time GPS readings of the vehicles location. A producer of this software is ESRI (Environmental Systems Research Institute). A producer for GPS chips is SiRF. Well-known companies in the GPS and mapping industry like Garmin, TomTom, and TeleAtlas get their chips and software from suppliers like this.

Most airports have their airside infrastructure already in a digital format from construction drawings. In most cases this would either be an Autodesk AutoCAD file (*.dwg format) or Bentley Systems' MicroStation (*.dgn format). These drawings are usually on a local grid system, for example with the origin on the crossing of a runway threshold with the runway centerline, which does not match the GPS coordinates. These drawings could form the basis for the moving map though. The construction drawings can be moved, rotated, and scaled onto the right GPS coordinates after which all intersections, ends, and bends of the airside infrastructure should be checked in the field to fine tune the coordinates on the map. The dwg or dgn format

April, 2008

would be converted into a GIS digital map software format and inserted into a GIS drawing file

with moving map compatibility for integration with other data that will be shown on the GIS

map.

This technology may be developed to different levels of sophistication. The more sophisticated

device may have more features. The strength of this device is the use of common GPS

technology to keep costs low. Proposed features associated with increasing levels of

sophistication may include:

• Device shows location, surrounding runways, taxiways, service roads, aprons, and

clearance areas.

Voice prompts when approaching a runway intersection.

• Runway incursion "hot spots" are displayed on the device

Pre-determined routes are given to ground vehicles shown, inclusive of cleared areas and

where to hold

• Real time, other traffic visible (aircraft and ground vehicles)

Applied GPS technologies are progressing in the marketplace at a fast pace, in part integrating

with cell phone technologies. Garmin's map supplier has been acquired by cell phone

manufacturer Nokia. Software that combines GPS techniques with cell-tower triangulation has

been developed to make it possible that people can see on a map on their cell phone the location

April, 2008

page: 27

of other cell phone users. [19] This technology currently does not offer real time updates

FAA Airport Design Competition for Universities Runway Incursion Mitigation Technology Proposal required for airfield operations. [20] As such, the technology researched in this project is limited to basic levels of sophistication, offering visual and aural queues of airfield location.

3.3 Interaction with industry and academia

As part of this research, prototype technology was developed and tested at the Daytona Beach International Airport. In addition, presentations of this technology were made to other members of industry and academia, including the Denver International Airport, flight instructors, flight students, and faculty of the Human Factors and Business Administration departments at Embry-Riddle Aeronautical University. Discussions with other partners included, Atlanta Hartsfield-Jackson International Airport, Atlanta, Georgia, and Tele Atlas. In addition, the FAA Office of Runway Safety provided the research team with a complete database of V/PD incidents. Details of interactions with these groups are found in Appendix G-1 of this document. Through these interactions, the technology was assessed for its potential ability to reduce vehicle runway incursions, its overall user-ability, and its potential risks to otherwise normal airfield operations.

April, 2008

The prototype technology tested in an operations vehicle at the Daytona Beach International Airport is illustrated in Figure 3-3.



Figure 3-3: Prototype GPS Technology in operations vehicle

During this process, interesting opportunities to apply the technology, other than for runway incursion mitigation, were offered by the industry experts. For example, during interaction with the industry an enthusiastic potential future user proposed features that not only contribute to runway safety, but to operational safety as well. The vehicle operator can mark items of interest into the GPS database, such as spotted fox holes, spotted alligators, F.O.D, cracks in pavement, and a breach in a fence. This is what is called "Points of Interest" in existing GPS devices. This

April, 2008

will enable the vehicle driver to return to these locations without searching for them again. This

saves time and will lead to less interruption of operations when the point of interest would be

located in an active area. At present, many vehicle drivers use (distracting) sticky notes for this.

Another feature that could be incorporated, as suggested by an Operations Supervisor at Daytona

Beach International Airport, is the idea of creating pavement grids. These grids divide the

pavement into sections, to enhance the ability to find beck certain locations. Moreover, the

location of each vehicle could be recorded continuously, so that if a runway incursion has

occurred, authorities could verify whether or not a particular vehicle has been involved.

4. Safety / Risk Assessment.

As part of this research, a comprehensive safety / risk assessment was performed. This

assessment addressed issues of concern to the FAA, through literature reviews and interviews

and testing with experts in industry and academia.

The FAA's Advisory Circular 150/5200-27, Introduction to Safety Management Systems for

Airport Operators, [21], presents a predictive risk matrix to assess the level and impact of risk of

incidents. This matrix is illustrated in Figure 4-1. The matrix identifies two areas that contribute

to risk: Likelihood and Severity. As depicted in the matrix, the greater the likelihood of a given

event occurring and/or the severity of a hypothetical incident, the greater the risk. "High risk"

includes events with higher likelihoods of occurring, resulting in events of higher severity, while,

April, 2008

page: 30

"low risk" includes events with less likelihood of occurrence or events with minimal or minor safety effects.

It is hypothesized that the technology presented in this study would reduce overall risk of vehicle runway incursions by reducing the likelihood of occurrence, primarily by improving situational awareness of vehicle operators.

Severity No Safety Hazardous Minor Major Catastrophic Effect Likelihood Goal: Reduce risk by Frequent reducing likelihood of occurrence Probable Remote Extremely Remote Extremely Improbable HIGH RISK MEDIUM RISK LOW RISK

Figure 4-1: Predictive Risk Matrix [21]

In addition to the FAA's Safety Management program advisory circular, the 2002 FAA Runway Safety Blueprint states that "human factors" is the common denominator in every runway

incursion. Therefore, minimizing human factors issues were a focus of this study's safety / risk

assessment.

Human factors issues associated with the proposed technology that may inhibit the mitigation of

runway incursions include creating an additional distraction to drivers, and concerns associated

with inaccuracies or obsolescence of any airfield database.

During meetings with airfield operators at the Daytona Beach International Airport and Denver

International Airport, as well as with members of the faculty in the Human Factors department at

Embry-Riddle Aeronautical University, it became clear that distraction of the driver by a GPS

device was an issue of concern. One human factors professor suggested that the distraction

might cause even further loss of situational awareness.

Published literature supports this concern, particularly for ordinary motor vehicles. "Potentially,

the use of such sophisticated systems while driving could adversely affect the ability of drivers to

control their vehicles safely and respond to potential hazards. Lack of attention and distraction

are already major contributory factors in many road accidents. Therefore, any system which

might add to this problem must be carefully designed. In this respect, it is critical that vehicle

navigation systems provide appropriate information when and where needed in a form that is

April, 2008

page: 32

easily digested by the driver." [22]

In an effort to minimize visual distraction, the location of the device during field testing was

placed in the middle of the dashboard, facing the driver, just like the GPS devices in personal

automobiles. In testing, the test driver did not have to turn or lower his head to see the screen and

hence did not lose sight of the outside surroundings. Other items found in the vehicles, such as a

working laptop computer and various radio transceivers, were found to have yielded a much

greater likelihood of driver distraction, according to the driver.

During testing at the Daytona Beach International Airport, the GPS unit did not cause any

distraction, and in fact, was revealed to aid in situational awareness during an event which

required ARFF deployment and immediate response.

Some concerns regarding any audio warning functionality of the GPS unit, such as giving

directions or providing audio warning when approaching a potential incursion area still exist, as

feedback from field testing and human factors research reveal that additional audio inputs in an

already busy audio environment create additional driver distractions. In field testing, it was

apparent that audio instructions from the air traffic control tower, communications via cell

phone, combined with local radio communications provided a cluttered audio environment, and

adding an audio functionality to the GPS unit technology may be at the sacrifice of concentrating

on other audio inputs.

Airport layouts are subject to change, especially at bigger airports or airports that grow. It is

therefore of vital importance that the maps keep being updated every time there is a physical

April, 2008

page: 33

FAA Airport Design Competition for Universities Runway Incursion Mitigation Technology Proposal Embry-Riddle Aeronautical University, Daytona Beach change in service roads, taxiways, runways, and aprons, or when signs change or get relocated. The changing of the maps should not be done by the airport itself, as this requires education of how the software works and it is too expensive to have a draftsman ready for this at each airport. However, someone from the airport should be responsible for the accuracy of the map. This should be the (Chief) Operations Officer. The requirement to update a map should be incorporated on a checklist that is to be used for infrastructural projects. We anticipate that the procedure to update an Airport Moving Map to be illustrated in Figure 4-2. This procedure should be incorporated in the airport's Airport Certification Manual (ACM). As such, any risk associated with inaccurate airfield map data should be minimized.

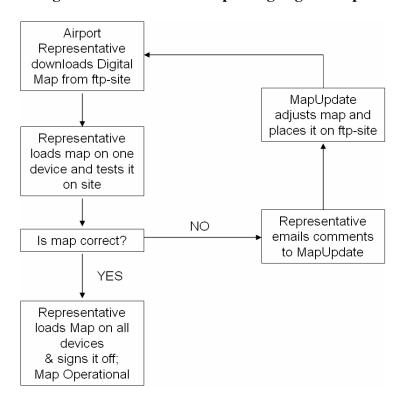


Figure 4-2: Procedure of Updating Digital Maps

Other, unexpected risks associated with the implementation of this technology may involve behavioral user interaction. For example, some drivers might have a wrong attitude towards the technology, perhaps trying to break the device when they caused a runway incursion, so that this person could claim that his device did not work. This would be a communication break-down between humans and technology. It will be helpful to make the drivers report immediately when the device does not work properly, as part of a non-punitive safety reporting system supported by management as suggested in the FAA Advisory Circular AC 150/5200-37 "Introduction to Safety Management Systems (SMS) for airport operators" [21]

5. Projected Impacts of Design and Financial Analysis

According to the FAA Runway Safety Report [2], the FAA aims to reduce the severity, number and rate of runway incursions through the mitigation of errors that contribute to collision risks. In fact, the report specifically mentions that "own-ship positioning equipment" will improve situational awareness. The FAA Blueprint indicates this more explicitly and even mentions situational awareness for vehicle drivers in this context and explains that increased situational awareness will reduce the chance on runway incursions. As such, it is evident, that the technology proposed in this study meets the FAA goals of improving runway safety and mitigating V/PD runway incursions by improving situational awareness.

April, 2008

page: 35

The Runway Safety Blueprint [4], published in 2002, also mentions that costs were the biggest

barrier to implement the Moving Map Display in aircraft or vehicles. Since 2002 there have been

major developments in GPS technology that has made such costs less prohibitive.

As part of this study, a cost implementation analysis was performed, using current estimates of

technology development, implementation, operation, and maintenance unit costs. In the

calculations for the cost per device were costs for the development of the digital map and the

required hardware. For smaller airports per unit implementation costs were estimated at

approximately \$2,200. For bigger airports this cost goes down to about \$700. The difference is

that the cost for development of the map is divided over more units than for smaller airports.

In comparison to ADS-B, which has been estimated to cost between \$9,500 and \$12,500 per

unit, the GPS device described in this report is about five times cheaper than ADS-B, and about

ten times FAA's 2002 estimate of \$20,000 per unit. For bigger airports the difference can get as

big as a factor of 17 for ADS-B and 25 to 30 times cheaper than FAA's estimate.

The costs for the development of the map ranges from about \$45,000 for airports with a simpler

layout to about \$77,000 for airports with a more complex layout. The updating of the map will

cost between \$5,000 and \$10,000 annually. The replacement rate of the hardware is estimated at

25%

Figure 5-1 shows examples of calculated costs of the GPS device. For more details about cost calculations refer to appendix G-2.

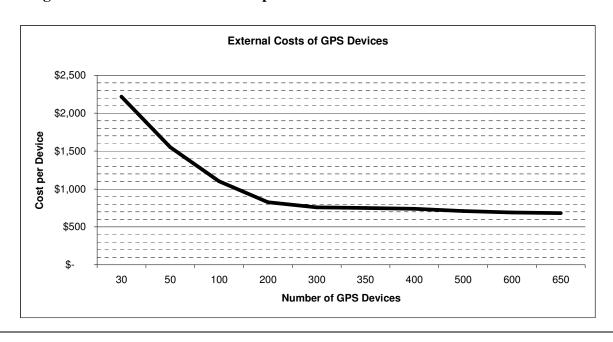
Figure 5-1: Per Unit Implementation Cost Estimates

			Cos	st for	Ann	ual Cost	An	nual Cost		
Order	Co	osts per	De	veloping	for U	Jpdating	for	Hardware	Airport	Passengers
Quantity	D	evice*	Dig	gital Map	Map)	Re	placement	Example	2006
30	\$	2,218	\$	45,500	\$	4,630	\$	3,750	DAB	310,457
50	\$	1,551	\$	45,500	\$	4,630	\$	6,250		
100	\$	1,101	\$	50,050	\$	5,475	\$	12,500		
200	\$	825	\$	50,050	\$	6,320	\$	25,000		
300	\$	759	\$	56,875	\$	7,165	\$	37,500		
350	\$	750	\$	63,700	\$	8,010	\$	43,750	DEN	47,325,016
400	\$	738	\$	68,250	\$	8,010	\$	50,000		
500	\$	710	\$	72,800	\$	9,700	\$	62,500		
600	\$	692	\$	77,350	\$	9,700	\$	75,000		
650	\$	681	\$	77,350	\$	9,700	\$	81,250	ATL	84,846,639

^{*:} includes pro-rated costs for development of digital map

Figure 5-2 shows the cost per device related to the amount of devices ordered. One can see that the costs go down to less than \$1,000 per unit when an airport orders over 100 units.

Figure 5-2: Costs of GPS Devices per unit Related to Number of Devices Ordered



April, 2008

page: 37

FAA Airport Design Competition for Universities Runway Incursion Mitigation Technology Proposal Embry-Riddle Aeronautical University, Daytona Beach J. Vlek, Project Lead, S. Young, Faculty Advisor The project costs only reflect the external costs. The airport has costs to incorporate it in their

Airport Certification Manual (ACM) and the FAA might want to evaluate the system as well.

Most of the additional costs for airports are cost for training and their project manager for the

system. Parts of these costs are already incurred, because this person usually works at the airport

already and just gets an extra task. Bigger airports might require a full-time employee designated

to maintaining and updating the system.

6. Summary and Conclusions

The research presented in this report identified an important yet underemphasized segment of

runway incursions, those caused by ground service vehicles. The technology described in this

report is an application of currently off-the-shelf GPS moving map hardware, enhanced with

software enhancements that identify airfield infrastructure and provide various visual and aural

warnings to vehicle drivers. The proposed GPS device is hypothesized to improve the situational

awareness of vehicle drivers at the airside of airports even in low visibility conditions. Compared

to most other mitigations against runway incursions this technology is found to be a relatively

inexpensive measure to achieve a lower runway incursion rate.

It is proposed that airside vehicles that regularly cross active areas be equipped with this device.

Such vehicles may include ARFF vehicles, airport security vehicles, tugs, buses, snow removal

April, 2008

page: 38

FAA Airport Design Competition for Universities Runway Incursion Mitigation Technology Proposal vehicles, de-icing trucks, or whichever other vehicle that airports or airlines feel it should be equipped.

Testing of the proposed technology in an active airfield environment and feedback from industry and academic experts revealed positive responses to the technology, other areas where such technology may be useful, and provided feedback as to minimizing any associated risk with implementing the technology. It is the opinion of the research team that this technology may be indeed a beneficial and affordable strategy to minimizing runway incursions.

Further research suggests performing a two-year pilot technology implementation project at an airport that has a high rate of V/PDs, such as Chicago O'Hare Field, Atlanta Hartsfield-Jackson International Airport, or Philadelphia International Airport, the airports at which a change in frequency of V/PDs will be most visible. Figure 6-1 illustrates a hypothetical schedule for such a pilot project.

Task Name

Quarter 1 Quarter 2 Quarter 3 Quarter 4 Quarter 5 Quarter 7

Apr May Jun Jul Aug Sep Oct Nov Dec Jan Feb Mar Apr May Jun Jul Aug Sep Oct Nov Dec

Pilot Project Initiation

Development GPS Devices and Map

Training & Update ACM

Start Field Test / Pilot Project

Evaluation 1

Evaluation 2

Evaluation 3

Evaluation 4

Evaluation 5

Other Airports Implementing GPS Device

April, 2008

page: 39

Figure 6-1: Potential Schedule for Pilot Project

Pilot project budget requirements would include airfield database software development, required hardware implementation, training, testing and evaluations, as well as for FAA and airport participation. A detailed budget estimated is presented in appendix G-2.

The proposed satellite navigation technique is already widely in use in cars in cities and on highways. This research has concluded that the GPS device technology would also a cost effective way to reduce vehicle/pedestrian deviations. As it takes advantage of increasingly accurate and increasingly less expensive technology, such a product would meet both the goals of the FAA to improve airfield safety at increasingly economical rates. It is hoped that those evaluating this proposed technology share this view.

April, 2008

page: 40

Appendix A: Contact Information

Faculty Advisor: Dr. Seth Young

Associate Professor, College of Business Embry-Riddle Aeronautical University

600. S. Clyde Morris Blvd. Daytona Beach, FL 32114

Tel. (386) 226-6723 Fax. (386) 226-6696 e-mail: youngs@erau.edu

Student Lead: Joost Vlek

joost.vlek@erau.edu yohst@hetnet.nl

Student Co-Authors

Richard Felix Genge Andrew Wilhelm

Email: gegne4a6@erau.edu Email: wilhea7e@erau.edu

Other Student Participants, Embry-Riddle Aeronautical University

Brent Appy Master of Business Administration
John Gagne B.S. Business Administration
Kevin Miller B.S. Business Administration
Abdrahim Mohamed B.S. Business Administration
Kenneth Schartel B.S. Business Administration
Andrew Sophinos B.S. Business Administration
Alex Wechsler B.S. Business Administration

Appendix B: Description of University

Embry-Riddle Aeronautical University is the world's oldest and largest university specializing in aviation and aerospace. It is the only accredited, aviation-oriented university in the world. Embry-Riddle is an independent, non-sectarian, not-for-profit, coeducational university serving culturally diverse students seeking careers in aviation, aerospace, business, engineering, and related fields.

The University offers more than 30 degree programs. These include undergraduate programs in aeronautical science; aeronautical systems maintenance; aeronautics; aerospace electronics; aerospace engineering; aerospace studies; air traffic management; applied meteorology; aviation business administration; aviation environmental science; aviation maintenance science; aviation management; civil engineering; engineering physics; global security and intelligence studies; homeland security; human factors psychology; mechanical engineering; safety science; software engineering; and space physics. Graduate programs are offered in aeronautics, aerospace engineering, business administration, human factors and systems, safety science, software engineering, and space science.

Embry-Riddle Aeronautical University is accredited by the Commission on Colleges of the Southern Association of Colleges and Schools to award degrees at the associate's, bachelor's, and master's levels. The College of Business at Embry-Riddle Aeronautical University is accredited by the Associated of Collegiate Business Schools and Programs (ACBSP).

In fiscal year 2006-2007, some 171 faculty members were involved in research and other activities with 151 sponsored projects. The total value of all active awards was more than \$27 million.

This project was conducted within the university's Airport Management Club, an organization sanctioned by the Embry-Riddle Aeronautical University Office of Student Affairs. The Airport Management Club is also sanctioned as official university student chapters of the American Association of Airport Executives and the Florida Airports Council.

Appendix C: Description of non-university partners

No non-university entities acted as official partners on this project. However, a number of external entities were consulted during the project. These entities include:

- Atlanta Hartsfield-Jackson International Airport
- Daytona Beach International Airport
- Denver International Airport
- FAA Office of Airports
- FAA Office of Runway Safety
- Tele Atlas

Appendix E: Evaluation of Educational Experience

Students

Joost Vlek

The design competition provided me with a meaningful learning experience with regard to runway incursions and GPS in particularly, topics that I knew the basics of, but not the very details. It further was a great opportunity to train my presentation skills, as we presented our idea at least five times internally or externally. It also introduced me to human factors. It was great to work in a team with ten participants with different nationalities of the Airport Management Club. I already knew a lot about airside operations as I have worked seven years internationally as an Airport Civil Engineer at a major airport consultant from Europe. For some projects I had to drive around on airsides, like for airside projects at Amsterdam Airport Schiphol (AMS), so I knew about the importance of preventing runway incursions beforehand.

Our biggest challenge was to figure out how the device works. We contacted Tele Atlas. This appeared to be helpful.

The idea of the GPS device arose out of brainstorming. We came up with a solution, and hypothesized whether or not this device would be helpful to reduce the number of runway incursions. We were surprised that it is not around yet. We were afraid that airports would not like our idea, so when we presented our solution to the Daytona Beach International Airport and

A-6

the Denver International Airport, we were surprised about the positive feedback. We think that we had a different approach to solutions to runway incursions, as many other solutions do not focus on V/PDs. This is due to our 'reverse approach' of coming up with a solution and investigating if it would work, rather than investigating what causes most runway incursions and then finding a solution for that.

Contact with the industry has been helpful, because the airports made us feel that we are on the right track and Tele Atlas gave us feedback on our questions.

As written above, I learned more about in-depth about runway incursions, GPS, and I trained my presentation skills. This knowledge is not particularly required to go back into the workforce, but it is a good 'nice to have', especially if we would end up being a winning team, whereas presentation skills are required. It has also been great to work with students and interact with the industry and academia, people that I otherwise would not have known. In that way the project was a networking experience. After submitting this report I will still do further study in how to make one of these devices really operational.

Richard Gegne

This year's FAA Design Competition has been a great experience for me. Taking on the challenge with some of my peers of the Airport Management Club also was a rewarding experience for me and broadened my knowledge about problems that arise at an airport during daily operations. I believe the competition was also a great addition to my Airport Management

major here at Embry-Riddle Aeronautical University. Furthermore I am convinced that this competition is an invaluable experience for me that will put me one step closer to becoming an airport manager. My team and I noticed right away that runway incursions are one of the biggest safety issues at airports. When we started thinking about the runway incursions we wanted to look at the problem from a different angle. While other working groups have focused on Operator Errors or Pilot Deviations, we put all our attention to Vehicle/Pedestrian Deviations (V/PD) to further reduce the amount of runway incursions.

Our research included several interviews with airport professionals who gave me and the team a great inside view of what problems actually arise at the airport that fall under the category of a V/PD. However, we found it difficult to acquire data about V/PD's from most of the airports we have contacted, because not many airports are willing to talk about their occurrences with Vehicle/Pedestrian Deviations. But in the end we made our way through several reports and actually found airport professionals that had a great impact on the way our final product was designed. Industry participation for the project was absolutely necessary because those are the one that have to deal with the problem of runway incursion every day and their experience report was extremely important to us.

The solution we came up with, I think can really increase the safety standards at airports and increase situational awareness of airport and airline employees to reduce the amount of V/PDs. During our research, I also increased my knowledge about other technologies that are already out there until this date and systems that are currently under development. The knowledge I gained during this project will definitely help me in the future when trying to go out in the workforce of

the aviation industry. Finally I have to give credit to my team. Everybody was highly motivated when working on the project and I think did a great job in thinking outside the box.

Andrew Wilhelm

During my work on this project I learned some valuable information about the current air transportation system. One of the key elements learned was how old some of the systems are that are still in use today. Many of the systems, such as radar, have been around since WWII. After looking at statistics on the high number of runway incursions, I realized that something needs to be done to update many of these systems. As we have found through the research, there are new technologies already in existence that could significantly reduce the number of incursions each year. Our project looks at one of these new technologies. The GPS system, which is being implemented in some areas of the air transportation system, is a valuable tool that can give very precise information about where something is at, wither it is a plane or a ground vehicle, in regards to other objects in a given area. In the words of Sir Francis Bacon, "Knowledge is Power" and knowing where obstacles are in the air and on the ground is half the battle in the prevention of serious incursions. I was especially pleased to work on this project due to the simple fact that few others have looked at runway incursions dealing with ground vehicles and pedestrians. Although only a small percentage of incursions involve vehicles and pedestrians, preventing just one fatal crash would make this system more than worthwhile.

As an Associate Professor in the College of Business at Embry-Riddle Aeronautical University, and faculty advisor to the university's student chapter of the American Association of Airport Executives, I am fully aware of the multitude of obligations that our undergraduate and graduate students must manage, and understand that devoting many hours to extracurricular projects takes significant dedication. The participation of a core group of these students devoted to this competition, given their other obligations was impressive, which stands as a testament to both the enthusiasm and educational rewards they expected to, and did, receive. This project in particular was performed entirely as an extracurricular activity, associated with the university's Airport Management Club. As such, those that participated received an educational experience far beyond their normal classroom curricula.

Specifically, this competition gave the students the ability to actively research an important airfield safety issue, brainstorm and develop a potential solution, and most importantly, refine the solution through interactions with industry, government, and academic experts in the fields of data analysis, airfield operations, economics, human factors, and information technology. This was truly a multi-disciplinary activity. In addition, the students learned to manage a large-scale project, by appropriately dividing tasks, and sticking to a tight schedule.

The learning experience seemed to appropriately match the level of education for those that participated. Leading the project was a graduate student with greater levels of real-world experience in large scale project management. Undergraduates who most actively participated in

this project were of junior or senior standing, with the education and confidence to perform literature-based as well as empirical research. For all the students, the opportunity to present project progress in a formal setting contributed to their oral and written presentation skills.

Perhaps the greatest challenge that students had to overcome was in the gathering of data, ranging from publicly sensitive data associated with individually reported runway incursion incidents, to proprietary GPS technology information. Numerous phone calls and e-mails eventually led to success in gathering data, but did create issues associated with overall project schedules, as gathering such data was a lengthy process.

This competition is certainly a valuable educational tool, and I do intend to continue encouraging students to participate. It is unclear whether this competition would be appropriate for a formal class project, as the time dedication to this competition may exceed the allotted time for a given class coursework. As an extracurricular project, the challenge to find students who have the time and dedication to follow through always exists, but when such students are found, the process has been revealed to be very rewarding.

One suggestion for this competition would be to assign a liaison from either FAA or industry to each project group. Such a liaison could be a helpful resource for information gathering, internal brainstorming, and overall project development. Perhaps an advisory partnership between a faculty member and an industry representative could serve as an enhancement to the current format. As a faculty member, I am grateful to the FAA and the Virginia Space Grant Consortium for the opportunity for our students to participate in such a worthy competition.

Appendix F: References

References

- [1] Federal Aviation Administration. Fact Sheet. "FAA Adopts ICAO Definition for Runway Incursions." Retrieved January 20, 2008, from http://www.faa.gov/news/fact_sheets/news_story.cfm?newsId=9612
- [2] Federal Aviation Administration. *Runway Safety Report, September 2007*. Retrieved January 18, 2008, from http://www.faa.gov/runwaysafety/pdf/rireport06.pdf
- [3] Federal Aviation Administration. *Runway Safety Data and Statistics*. Retrieved February 5, 2008, from http://www2.faa.gov/runwaysafety/data/ri tot.cfm
- [4] Federal Aviation Administration Office of Runway Safety. (2002). *Runway Safety Blueprint 2002-2004*, p. 5, A-5. Retrieved April 1, 2008, from http://www.faa.gov/runwaysafety/pdf/blueprint1.pdf
- [5] Federal Aviation Administration Office of Safety and Standards. (August 2007). Reducing the Potential for Vehicle/Pedestrian Deviations (V/PD) and Runway Incursions. Retrieved February 12, 2008, from http://www.faa.gov/airports_airtraffic/airports/airport_safety/media/vpd_briefing.pdf
- [6] NASA Langley Research Center, *Runway Incursion Prevention*. Retrieved February 2, 2008, from www.nasa.gov/centers/langley/pdf/70866main_FS-2000-09-53-LaRC.pdf
- [7] Prinzel III, L.J. and Jones D.R., NASA Langley Research Center; Cockpit Technology for Prevention of General Aviation Runway Incursions. Retrieved February 2, 2008, from http://amelia.db.erau.edu/nasacds/200705Disc1/research/20070018290 2007018395.pdf
- [8] Federal Aviation Administration. Fact Sheet. Retrieved February 2, 2008 from www.faa.gov/.../enroute/surveillance_broadcast/program_office_news/media/Fact_Sheet_6-6-07_APA.pdf
- [9] Beneigh, Ted, 2007, Communications, Navigation & Surveillance Systems.
- [10] FAA Capstone Program. Retrieved February 10, 2008 from http://www.faa.gov/about/office_org/headquarters_offices/arc/programs/capstone/media/Alaska%20Sep%20Standards%20Statement_Final_Rev1.pdf
- [11] ADS-B Technologies, LLC. Retrieved February 10, 2008, from http://www.ads-b.com/

- [12] Garmin, http://www8.garmin.com/aviation/Safe_Flight_21_v0.69a.pdf, Accessed February 2, 2008.
- [13] Aircraft Technology Engineering & Maintenance Farnbourgh 2006 Special, *Runway incursion prevention*. Retrieved February 2, 2008, from http://www.aviationindustrygroup.com/index.cfm?format=1345
- [14] Federal Aviation Administration. *Advisory Circular AC 150/5340-1J Standards for Airport Markings*. Retrieved February 12, 2008, from http://www.airweb.faa.gov/Regulatory_and_Guidance_Library/rgAdvisoryCircular.nsf/0/8852e94e6586fdd28625700300509565/\$FILE/150-5340_1j.pdf
- [15] Federal Aviation Administration Office of System Safety. (not dated). Airport Ground Vehicle Operations, an FAA Guide. Retrieved February 6, 2008, from http://www.faa.gov/runwaysafety/asw/downloads/AGVO-guide.doc
- [16] Ackerman, Holly R., Sept. 2007, FAA, Industry Set Runway Safety Plan, Airport Report. Retrieved February 2, 2008, from http://www.aaae.org/fs03/Airport_Reports/9-1-07.pdf
- [17] Betz, J. W., et al. (2006). *Understanding GPS, Principles and Applications* (Second Edition). In (E. D. Kaplan & C. J. Hegarty, Eds.). Norwood, MA: Artech House.
- [18] El-Rabbany, A. (2006). *Introduction to GPS, the Global Positioning System* (Second Edition). Norwood, MA: Artech House.
- [19] Vascellaro, J. E. (2007, January 17). Gadgets: Social networking gets easier by cellphone; More companies add GPS services to track friends and family. *The Wall Street Journal Europe*, p. 31.
- [20] Vascellaro, J. E. (2007, July 17). Business Technology: Sprint to Offer Loopt's 'Friend Finding' Service. *Wall Street Journal. (Eastern edition)*, p. B4.
- [21] Federal Aviation Administration. *Advisory Circular 150/5200-37 Introduction to Safety Management Systems for Airport Operators*. Retrieved February 12, 2008, from http://www.faa.gov/airports_airtraffic/airports/resources/advisory_circulars/media/150-5200-37/150_5200_37.pdf
- [22] Burnett, G. E. "Turn right at the traffic lights" The requirement for landmarks in. *The Journal of Navigation*, *53*(*3*), 499-510. Retrieved April 5, 2008, from http://www.cs.nott.ac.uk/%7Egeb/Jnl%20nav-LM%20paper.pdf

Other Sources

"Airport Runway Crashes and Near-Misses Can Be Reduced with ARIPS." <u>Norris Electro Optical Systems Corp.</u> 7 Sept. 2008. Retrieved February 12, 2008 from http://www.norriseo.com/

Federal Aviation Administration. (May 21, 2004). Federal Aviation Administration Safety Management System Manual. Retrieved March 24, 2008, from http://platinum.ts.odu.edu/Apps/FAAUDCA.nsf/FAA_SMS_Manual-Version_1_1. pdf

Federal Aviation administration. Fact Sheet. March 23, 2007. "Increasing Runway Safety With GPS Aircraft Positioning". Retrieved February 7, 2008, from http://www.faa.gov/news/fact_sheets/news_story.cfm?newsId=8409

Federal Aviation Administration. (March 31, 2008). *Advisory Circular 150/5210-20 – Ground vehicle Operations on Airports*. Retrieved February 12, 2008, from http://www.faa.gov/airports_airtraffic/airports/resources/advisory_circulars/media/150-5210-20/150_5210_20_chg1.pdf

Green, P. "paper presented at the Automotive Land Navigation Conference, June 18, 1997." Potential Safety Impacts of Automotive Navigation Systems. Retrieved March 21, 2008, from http://www.umich.edu/%7Edriving/publications/ALNC-Green1997.pdf

"Runway Incursion Prevention - Cockpit Displays Could Help Reduce Accidents." National Aeronautics and Space Administration. Sept. 2000. Langley Research Center. Retrieved February 12, 2008 from http://www.nasa.gov/centers/langley/news/factsheets/RIPS.html

Sharma, A. (2008, January 14). Who Keeps Digital Maps Going in Right Direction? *Wall Street Journal*, p. B1.

Strayer, D. L. & Drews, F. A. Cell-Phone–Induced Driver Distraction. Retrieved March 21, 2008, from http://www.psych.utah.edu/AppliedCognitionLab/cdir.pdf

Strayer, D. L., Drews, F. A., Albert, R. W. & Johnstob, W. A. "Why do Cell Phone Conversations Interfere with Driving?" Retrieved April 12, 2008, from http://www.psych.utah.edu/AppliedCognitionLab/TRB1.pdf

Appendix G-1: Interview Reports and Meeting Reports

Interview Report

Who : Mr. Andrea Luethi

Job description : Flight Instructor at Embry-Riddle Aeronautical University

Date : February 13, 2008

Interviewed by : Joost Vlek

Subject : ADS-B

Embry-Riddle Aeronautical University (ERAU) has ADS-B data link units (receivers and transmitters) on all its aircraft. With this, ERAU can track all its aircraft, airborne or not. ERAU has an ADS-B antenna on top of the College of Aviation at DAB airport. All aircraft on the ground and in the air in the vicinity, no matter at which height they fly, can be seen on ADS-B displays, also non-ERAU aircraft, provided that they have a transponder. Aircraft without an ADS-B transmitter can still be seen, but do not get indicated with a flight number and altitude is unknown.

Mr. Luethi showed us a Garmin PowerPoint presentation with the basics of ADS-B. Next, he showed the ADS-B display at the 'flight center' of ERAU. Lastly, he started up and showed the display in one of the flight instruction aircraft. Pilots can zoom in and out on a digital map on the aircraft with real-time moving aircraft. Aircraft moving on the ground and flying in the vicinity of DAB could be seen on screen via symbols. Taxiways and runways are indicated with a tag.

The map did not show service roads on the airport.

Conclusion:

Although the airport map did not show service roads on the ADS-B display, it looked like this could be done though, after altering the map. Then, airside ground vehicles could be equipped with an ADS-B transmitter. These vehicles should be assigned a symbol other than symbols representing aircraft. These vehicles should then also get displays to show the infrastructure. This would be more expensive than our proposal of putting 'street-like' satellite navigation in the ground vehicles. Furthermore, this system would require more training to ground vehicle operators.

Meeting Report

Attendants : Daytona Beach International Airport (DAB)

Mr. John M. Murray [JM] - Operations Supervisor

Mr. Steve Ward [SW] – Airport Operations Agent / Future User of our Device

Embry-Riddle Aeronautical University – Human Factors (HF)

Dr. Shawn M. Doherty [SD] Dr. Kelly J. Neville [KN]

Embry-Riddle Aeronautical University - College of Business

Dr. Seth Young

Members of Airport Management Club

Date : March 12, 2008

Time : 5.30PM - 7.00PM

Venue : Daytona Beach International Airport, Daytona Beach, Florida

Subject : Presentation of proposal

Goal : Feedback from DAB's Operations Supervisor and future user

(the 'Industry'), and Human Factor professors (Academia)

Summary:

"This should have been around already for years."

"This is thinking outside the box."

"We can use this device in even more ways than just this."

Daytona Beach International Airport (DAB):

DAB is an airport with relatively a lot of flight movements due to that two of its tenants are flight schools, amongst them our own Embry-Riddle. Lots of future pilots get trained here, making it extra vulnerable to runway incursions caused by pilot deviations. It should be noted that DAB has not experienced a runway incursion caused by vehicle drivers (V/PD) in a decade. The only one reported appears to be wrongfully administered. DAB has 54 AGVO (Airport Ground Vehicle Operations) trained vehicle operators, including DAB personnel, FAA, and fuel services.

Short background of Attendants:

Mr. John M. Murray is Operations Supervisor and has been working for DAB for three years, after retiring from FedEx.

Mr. Steve Ward is Airport Operations Agent and is one of the envisioned future users of our proposal. He has been working for DAB for 10 years. He daily drives around at DAB's airside, including its runways and taxiways. Most of the time, he is the only person in the vehicle, without any backup.

Dr. Shawn Doherty is a human factors professor, employed by Embry-Riddle for eight years.

Dr. Kelly Neville is a human factors professor, employed by Embry-Riddle for one year. She has worked as a human factors professional for seventeen years, previously with the Air Force Research Laboratory and CHI Systems, Inc.

Report:

We gave a presentation of runway incursions in general, existing mitigations, and, most importantly, our GPS device. After the presentation we went into discussion with the attendants. This report focuses on the feedback.

During the discussion:

- JM pointed out that DAB has not experienced a V/PD in a decade. So for DAB it would not prevent any V/PD's, but he still saw the value of our GPS device for other airports and other uses at any airport. JM recommended us to "push it up the ladder at FAA" as far as we can. "This is thinking outside the box."
- JM said that DAB language (communication) is an issue regularly.
- JM informed us about 'tough laptop', a laptop with GPS next to a driver. This distracts the driver's attention from the outside surroundings. He preferred our solution, because it would give the driver less distraction.
- After the meeting JM advised that for training drivers have to drive a round during a session, sign-off sheets, and a test would be required.
- Pavement grids could be incorporated.
- SW stated that our device would be very helpful especially under low visibility conditions and "this should have been around already for years".
- SW stated that routine becomes a factor when you do the same task over and over again, and there is a possibility of forgetting the runway that one approaches. It is a good device to remind ops personnel when memory leaves you alone. "This would be great to have." "It doesn't let you slide."
- SW stated that not everybody that is driving on the airfield always has the exact layout of airfield in mind and is aware of its position (especially complex airfields). The device would help them with this. However, alert should not be too sensitive otherwise ops person would just turn it off (practical test needs to be applied).
- SW also saw many other uses for the device that we had not thought of ourselves: mark locations of cracks in pavement, breaches in fences, fox holes, FOD, signs. In other words: operational safety would benefit from our device. SW stated that he is now using post-it notes to record these locations.

- SW stated that the voice warnings should be definitely incorporated in the device. The device should take driving speed into account so that warnings come in a timeliness way allowing the driver to take corrective action when necessary.
- It was noted that runway incursions that are about to happen, but that don't happen because of corrective actions, are not recorded. So the device might be more helpful than statistics will indicate.
- SD advised us to address the following in our report:
 - o Distraction of the driver by the device
 - Location of the device in the car
 - The device would be useful in low visibility, but would the costs be worth it in good visibility? What impacts would it have in good visibility. Explain why it is better than a paper map.
 - Are the costs worth it, considering the device addresses only a minority of the runway incursions?
 - Why do we think it improves situational awareness? Maybe it makes situational awareness worse by distraction.
- KN stressed that updates of the moving maps are to be very accurate. Inaccurate maps (where an update wasn't made or wasn't accurate) would be a source of communication breakdown between the technology and users. Users would expect the maps to be accurate and if the technology does not warn of the possibility of inaccuracy (i.e., technology does not communicate key info to the user), then you have a communication breakdown and serious mistakes may be made.
- KN advised us to try to find unexpected consequences coming along with our device.
- KN advised us to look for a real case of a V/PD that has happened and that could have been prevented by our device. This would build our case. Or use one of Steve's close-call scenarios. Steve's recollection of a close-call would be just as convincing as an actual V/PD and would be richer in terms of the amount of detail. Further, he could tell you what might have been different if he had the GPS device you are proposing. Expertise is invaluable for many reasons, including when it comes to really understanding the constraints and opportunities of your problem space and evaluating your candidate solutions. Steve is an amazing resource.
- KN advised us to look into literature about the relationship of car accidents and the use of GPS devices.

Other comments from a human factors perspective:

- Where are possibilities of communication breakdowns between humans and technology?
- What is the systems reaction in emergency situations?

 There is a tendency to focus on the typical-use scenarios when designing systems. What happens in an emergency or atypical scenario? Is the GPS device still supportive and

useful and can it be made more so? Or does it add to the chaos because it is easily misinterpreted or misused by a panicked person? Are new communication breakdown risks revealed?

Other comments:

• Explain relationship between new ICAO definition of runway incursion and increase in registered runway incursions since ICAO's definition has been adopted.

Concerns:

- 1. Distraction
- 2. 'Blaming the device'
- 3. Keep the maps accurate and updated

Field Test

Attendants : Daytona Beach International Airport (DAB)

Mr. Steve Ward – Airport Operations Agent / Future User of our Device

Embry-Riddle Aeronautical University

Joost Vlek

Date : April 2, 2008

Time : 8.30AM - 10.00AM

Venue : Daytona Beach International Airport, Daytona Beach, Florida

Subject : Field test with Garmin road GPS device on DAB's airside

Goal : Address concerns raised at the presentation held on March 12, 2008 at DAB

Introduction:

One of our team members has a road GPS device. While driving near DAB we noticed that the runways and taxiways are on its moving map, except for their designation. After the presentation of our proposal at DAB, John Murray, the airport's Operations Supervisor, suggested that we take the device out and drive around on airside. This way we could not only see if the map is accurate, but also if the concerns raised at the presentation could indeed be observed and if there are other issues that might show up.

Field Test:

The visibility was good with clear skies. We placed the GPS device in the middle of the dashboard of the airport's pickup truck and started driving on the airside for inspections. After the device had been started up and satellite reception was acquired we headed for the apron towards the taxiways. On all taxiways that we drove on, the map showed our position accurately. However, the map did not show us on the centerline of some taxiways. The accuracy can be stressed by that the speed indicated on the device was always matching the speed on the vehicle's speedometer, even when slowing down or speeding up. This was already observed when the authors took it for a test ride on the roads. This indicates that the position of the car gets checked very frequently, at least multiple times per second, a must for our device.

DAB's service roads are not on the map. When we were driving on the service roads it showed us driving through green areas, indicating grassed areas. In this case the device did not assume that we were on a nearby road or taxiway. During an earlier road test we discovered that when we drove on a close parallel road that was not on the map, the device assumed we were on the other road. After a couple of seconds it showed our position wrongfully on the other road. This cannot be tolerated with our device.

During our test drive there was a problem with a landing gear of an aircraft on approach, causing three ARFF vehicles and an airport operations vehicle to come out to the runway. During this event, the device had not caused any distractions to Mr. Ward.

Concerns:

The concerns raised at the meeting were:

- 1. Distraction
- 2. 'Blaming the device'
- 3. Keep the maps accurate and updated

Outcome:

1. Distraction

After witnessing the nose gear incident we could carefully go into the direction of concluding that the device does not cause distraction. It might help that airside layouts are more open than more closely constructed landside infrastructure.

2. 'Blaming the device'

This concern could not be witnessed. This might occur only after the driver was involved in an incident, which we were not.

3. *Keep the maps accurate and updated*This can not be witnessed with a test drive like this. This is a matter of accuracy and attention with the airport operator when infrastructural projects take place.

Other:

We inquired John Murray, Operations Supervisor at DAB, on how many vehicles would probably be equipped by our device. DAB has 54 trained AGVO drivers. They operate 25 to 30 vehicles that drive on movement areas. This number includes airport operations' surveillance vehicles, fuel trucks, and five ARFF vehicles. The movement areas are defined as the runways and taxiways. The aprons are considered as non-movement area. At any one time there would be about ten vehicles in active areas. It would not be appropriate to have only ten devices at the airport, because this leads to that people have to get them from other cars when they drive another vehicle. People are lazy by nature and in order to avoid that people go out without a device, all the 25 to 30 vehicles should be equipped with our device, also because they are to be mounted to the vehicle to prevent theft, making it difficult to get them out and place in another vehicle.

Meeting Report

Who : Mr. Jason Taussig [JT]

Job description : Agency Trainer – Denver International Airport (DEN)

Date : April 4, 2008

Attendants : Jason Taussig, Richard Genge, Joost Vlek

Subject : Runway Incursions; GPS Device

One of Mr. Jason Taussig's duties at DEN is to coordinate programs to train vehicle operators. He visited Embry-Riddle Aeronautical University. He is an Embry-Riddle alumnus. He showed us a PowerPoint presentation about runway incursions at DEN. We showed him our device.

- JT informed us that DEN has had seven runway incursions in the period between December 2006 and February 2008 that had not been caught by FAA. Six of the V/PDs were a vehicle deviation and one was an operational error.
- JT that for vehicles that are crossing taxiways and runways our device would be helpful; certainly for snow vehicles and operations vehicle and in conditions where the runway visual range (RVR) is less than 600 feet.

City of Denver has the following vehicles active on airside:

- Operations, Fire, and Maintenance for about 350 vehicles
- JT stated that FCC currently has issues with transponders (to locate vehicles) in vehicles, because transponders are designed for aircraft. Our device would be a great alternative. Currently FCC and FAA working out an agreement to allow transponders in vehicles for ASDE X. Additional costs will be added to have interface with vehicle operators.

Human Factors:

- 1. How will it impact the driver that is already listening to three or four radios?
- 2. How to catch people that do not report, or that have the wrong attitude?
- 3. Should the device record time and location? If yes, how to protect the data for the aviation industry, so that it can be handled in an open manner (to make aviation safer) instead that people will want to destroy the data?

Contact Report

Contacted : Hartsfield-Jackson Atlanta International Airport / Federal Aviation Administration

Contactor : Joost Vlek

Contact Media : Phone, Email

Date : Spring 2008

Subject : V/PD Database

We contacted Hartsfield-Jackson Atlanta International Airport (ATL) for requesting their FAA forms 8020-25 "Investigation of V/PD Report" and forms 8020-24 "Preliminary V/PD Deviation Report", to be able to better understand the circumstances that are involved in a runway incursion. ATL did not want to share these forms with us, because the documents contain names of those involved. We then tried to obtain the forms from the FAA. Also at FAA, people were hesitant first and did not know if they were permitted to share these forms. We had contact with the following FAA employees:

- 1. Linda Berkowitz (FAA) Lead Airport Certification Safety Inspector, Airports Division, Southern Region, who forwarded us to
- 2. Anna Collin (FAA), who forwarded us to
- 3. David Webb (FAA) from Washington Runway Safety Office, who forwarded us to
- 4. Theresa Payne (FAA), who got
- 5. Michael Vendetti (FAA) to send us a V/PD database with thousands of cases.

In the end we did not have the requested forms, but we had a database with thousands of individual cases and their circumstances, basically giving the information that we wanted.

Contact Report

Contacted : Tele Atlas, Mr. Donald Cooke

Contactor : Joost Vlek

Contact Media : Email

Date : March 6, 2008 & March 25, 2008

Subject : Moving Maps, Geo Fencing, Mapping Software

"I think you have two challenges: one is to make a digital map of the runway or simulated runway, and the other is to find software which can manipulate and display the map and display real-time GPS readings..."

Mr. Cooke recommended us to use ESRI GIS software. "It's not free but should be affordable to the University. ESRI has systems that will do everything you would need to do both in adjusting and aligning the maps and implementing the in-vehicle display. You may find that some of their users have already implemented similar systems -- it's basically a "geofencing" application."

Contact Report

Contacted : American International Group, Inc. AIG

Carson Lyons

Contactor : Joost Vlek

Contact Media : In person

Date : Spring 2008 Semester

Subject : Insurance

We briefly spoke to Mr. Lyons when he was on campus. He could not tell us whether or not insurance premiums would go down (because chance on a runway incursion potentially goes down) when ground vehicles would be equipped with our device. If insurance premiums would go down, this would lead to less insurance expense and to more savings, reducing the cost of projects involving GPS devices in ground vehicles at airports.

Appendix G-2: Cost Calculations

- Costs are based on an experienced company (start-up inefficiencies are excluded).
- Costs for FAA are not taken into account.
- Costs for device determined at \$500;

Road GPS units sell for \$200 for the simplest to \$800 for the more advanced ones.

Airports will experience the following additional cost factors:

• Cost of including the device in the ACM

Unknown and partly incurred cost, because ACM is to be updated an a regular basis anyway.

• Cost for training of all required drivers

Unknown and partly incurred cost, because training is to be provided anyway.

Project Manager or Operations Officer

Unknown and partly incurred cost, because this person is on the payroll already.

Unit Rates Used for Cost Calculations

Cost of device	\$ 500.00
Draftsman / hr	\$ 100.00
Project manager / hr	\$ 150.00
Airport Operations Supervisor	\$ 125.00
Annual Replacement Rate Hardware	25%

Cost Calculation for 30 Devices (for example Daytona Beach International Airport - DAB)

ITEM	DESCRIPTION	QTY UNIT UNIT RATE	TOTAL
Device	GPS receiver, software, processor, hardware	30 no. \$ 500.00	\$ 15,000
Develo	pment Of Digital Map		
	Draftsman	200 hr \$ 100.00	\$ 20,000
	Project manager @ 50% of hours of draftsman	100 hr \$ 150.00	\$ 15,000
		Sub-Total Digital Map:	\$ 35,000
		Overhead 30%:	\$ 10,500
		Sub-Total External Cost	: \$ 60,500
		Unforeseen - 10%:	\$ 6,050
		External Cost:	\$ 66,550
		Cost per Unit:	\$ 2,218

Estimated Annual Cost for Updating Map

External Costs	
Draftsman	20 hr \$ 100.00 \$ 2,00
Project Manager	4 hr \$ 150.00 <u>\$</u> 60
	Sub-Total External Cost: \$ 2,60
	Overhead 30%: \$ 78
	External Cost: \$ 3,38
Internal Cost Operations Officer / Project Manager	10 hr \$ 125.00 \$ 1,25
	Total Annual Cost: \$ 4,63

Estimated Annual Cost for Replacing Hardware	\$ 3,750
--	----------

Cost Calculation for 650 Devices (for example ATL)

ITEM DESCRIPTION	QTY UNIT UNIT RATE	TOTAL
Device GPS receiver, software, processor, hardware	650 no. \$ 500.00	\$325,000
Development Of Digital Map		
Draftsman	340 hr \$ 100.00	\$ 34,000
Project manager @ 50% of hours of draftsma	n 170 hr \$ 150.00	\$ 25,500
	Sub-Total Digital Map:	\$ 59,500
	Overhead 30%:	\$ 17,850
	Sub-Total External Cost:	\$402,350
	Unforeseen - 10%:	\$ 40,235
	External Cost:	\$442,585
	Cost per Unit:	\$ 681

Estimated Annual Cost for Updating Map

External Costs		
Draftsman	50 hr \$ 100.00	\$ 5,000
Project Manager	10 hr \$ 150.00	\$ 1,500
	Sub-Total External Cost:	\$ 6,500
	Overhead 30%:	\$ 1,950
Internal Cost	External Cost:	\$ 8,450
Operations Officer / Project Manager	10 hr \$ 125.00	\$ 1,250
	Total Annual Cost:	\$ 9,700

Estimated Annual Cost for Replacing Hardware	\$ 81,250
--	-----------